Registration - *Everyone is Welcome!*

Name:	Please indicate the number of people attending each tour:
Representing:	Sheyenne River Valley: June 15
Mailing Address:	Devils Lake Area: Working with Water June 22
	Fort Berthold Rural Water: Providing for the People June 29
City: State/Province:	 Bottineau Area: Missouri to Metigoshe July 10 Missouri River: More Than the Big Muddy July 12
Zip/Postal Code:	— Fargo Area: Weather Modification and Wine August 9
Phone:	— Total people \$30/person per tour = Total \$
E-mail:	
Special Needs:	Return this form and payment to: PO Box 2254, Bismarck, ND 58502
Tour registration fees are non-refundable and must be	Make check payable to NDWEF

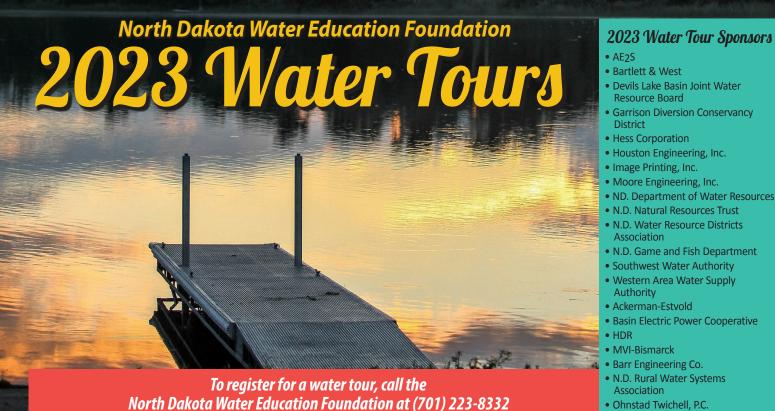
received one week prior to the tours.

A confirmation letter outlining the schedule and departure location will be sent to registrants one week prior to each tour. For more information contact: North Dakota Water Education Foundation (701) 223-8332 • jellingson@ndwater.net




North Dakota Water **Education Foundation** PO Box 2254 Bismarck, ND 58502


NON-PROFIT ORG U.S. POSTAGE PAID **BISMARCK, ND** PERMIT NO. 433



Ohnstad Twichell, P.C.



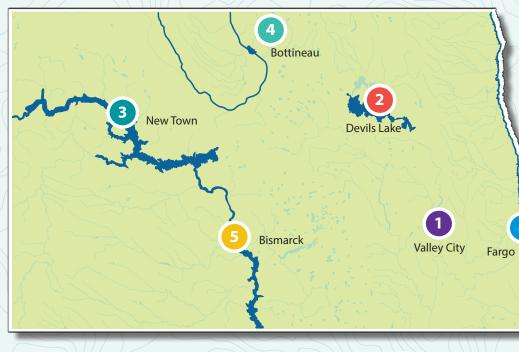
Sheyenne River Valley – June 15 The Sheyenne River is a 591-mile-long river flowing through seven counties in eastern North Dakota. The river is home to a fish hatchery, state park, dams and recreational facilities. Participants will visit Baldhill Dam and Lake Ashtabula. The tour will highlight progress on flood control projects taking place in flood-impacted communities. The tour begins and ends in Valley City. The tour will be limited to the first 50 registrants so please register in advance.



This tour will focus on the critical outlets and flood control infrastructure components in the Devils Lake Basin. Join us for the Devils Lake area tour to see the ongoing effects of high water, mitigation efforts that have been implemented to reduce the impacts of flooding, and some of the many recreational opportunities the additional waters have created. The tour begins and ends at Lake Region State College in Devils Lake.

North Dakota Water Education Foundation 2023 Summer Water Tours

North Dakota Water Education Foundation tours offer a firsthand look at North Dakota's critical water issues and initiatives. Visit sites across the state in a series of one-day tours which include a variety of professionals and local leaders representing different viewpoints. Tour participants learn about water supply, fish and wildlife conservation, water quality, flood protection, water conservation, irrigation, and beneficial water use. Individual registration is \$30 per person and includes tour transportation, lunch, refreshments, informational material, and a one-year subscription to *North Dakota Water* magazine.





Dakota Tourism

4 Bottineau Area: Missouri to Metigoshe – July 10

This tour will focus on how the Northwest Area Water Supply (NAWS) project is bringing Missouri River water to the Bottineau area and how international boundaries impact management on Lake Metigoshe. This tour begins and ends in Bottineau.

Missouri River: More Than the Big Muddy – July 12

On this tour, learn all about Missouri River water uses. Stops include Harmon Lake, Smith Grove Wildlife Management Area, Mandan Intake and Cross Ranch State Park, which will provide an opportunity to learn more about the Missouri River system and the river's flora and fauna. *Get up close and personal with the great river on a Lewis and Clark Riverboat ride courtesy of AE2S.* The tour will begin and end in Bismarck.



Fargo Area: Weather Modification and Wine – August 9

This tour of Weather Modification International, a world leader in cloud seeding technology, will feature how water management in western North Dakota, through cloud seeding, impacts job growth and technology development in the Red River Valley. Tour participants will learn about this important water management tool and how it helps ag producers. Additional tour stops include an NDSU specialty crop research facility and 4e Winery, a Pride of Dakota winery.

3 Fort Berthold Rural Water: Providing for the People – June 29

5

On this tour we will learn how the Fort Berthold Rural Water System provides potable water to all Fort Berthold residents. The Three Affiliated Tribes, through Fort Berthold Rural Water, works toward meeting the water needs of the entire Fort Berthold Indian Reservation by providing the best available, reliable and safe water supply to residents. It serves the New Town Little Shell Segment, Four Bears Segment, Mandaree, Twin Buttes, Parshall Lucky Mound and White Shield. We will also stop at the Native Green Grow (NG2) project, which is a 40-acre multi-part project in Parshall helping the MHA Nation achieve food sovereignty. This tour begins and ends in New Town.